TQ625 952



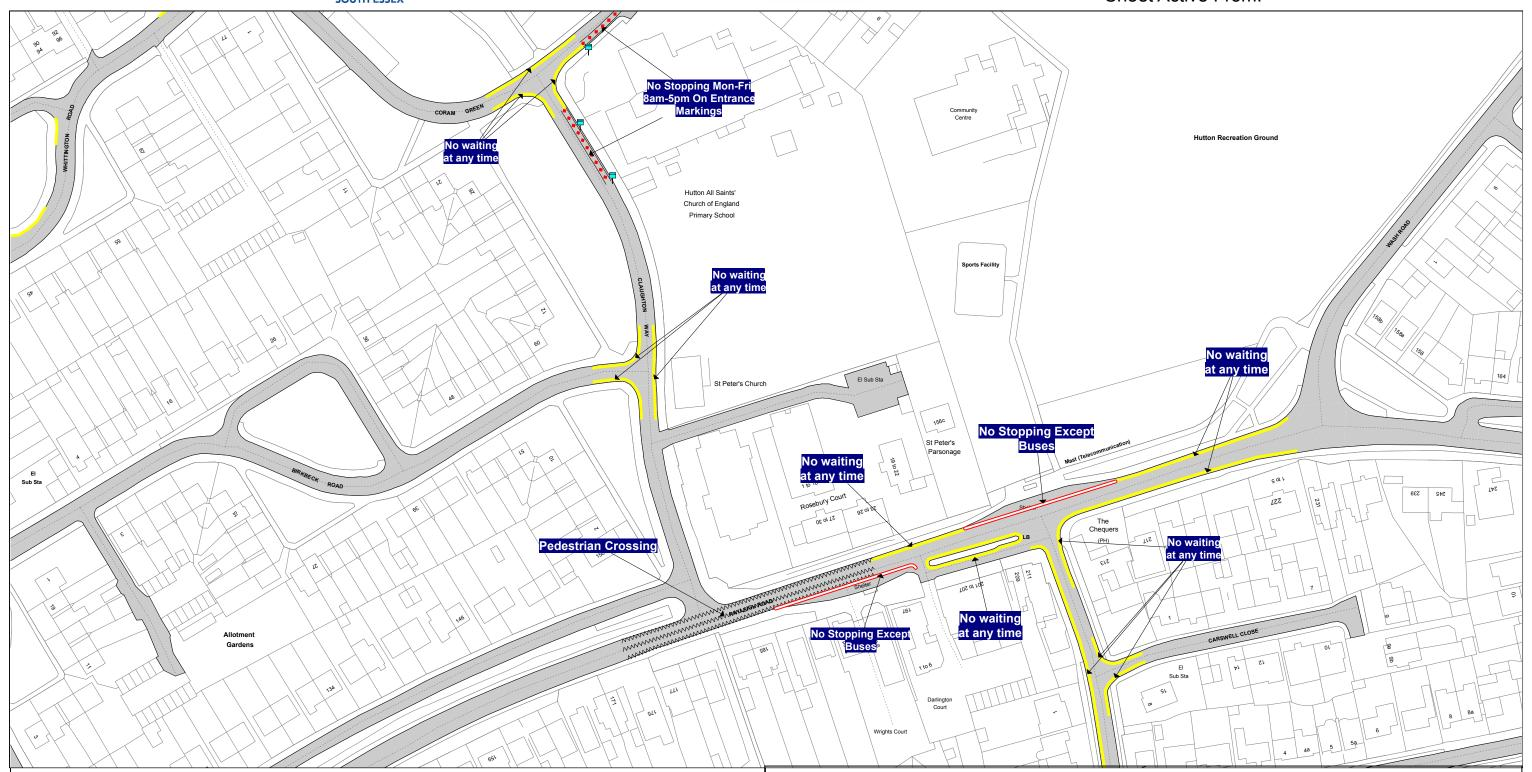
The South Essex Parking Partnership Civic Centre Duke Street Chelmsford CM1 1JE



Essex County Council County Hall Chelmsford Essex

Sheet Revision Number: 1

Sheet Active From:



SEE STATIC MAP SCHEDULE LEGEND FOR RESTRICTIONS DISPLAYED

Scale - 1:1250 @ A3 0 Metres

Title - South Essex Partnership -Street Waiting, Loading and Parking Plans

100

Produced from Ordnance Survey 1:1250 mapping with permission of the Controller of Her Majesty's Stationary Office (c) Crown Copyright Licence No. 100019602 Unauthorised reproduction infringes Crown Copyright and may lead to prosecution or Civil Proceedings

TQ625 952



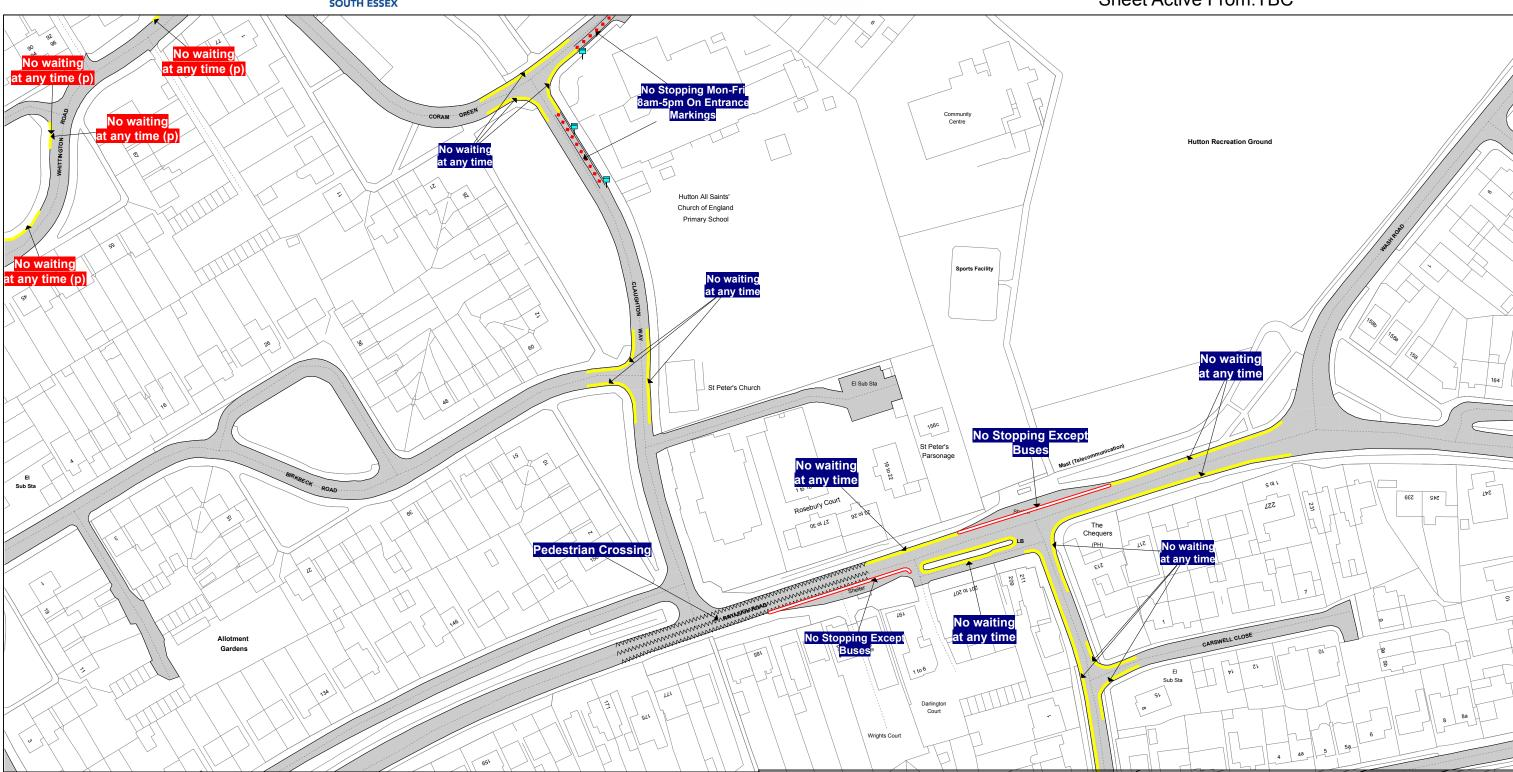
The South Essex Parking Partnership Civic Centre Duke Street Chelmsford CM1 1JE



Essex County Council County Hall Chelmsford Essex

Sheet Revision Number:

Sheet Active From:TBC



SEE STATIC MAP SCHEDULE LEGEND FOR RESTRICTIONS DISPLAYED

Scale - 1:1250 @ A3 0 Metres 100

Title - South Essex Partnership -Street Waiting, Loading and Parking Plans

Produced from Ordnance Survey 1:1250 mapping with permission of the Controller of Her Majesty's Stationary Office (c) Crown Copyright Licence No. 100019602 Unauthorised reproduction infringes Crown Copyright and may lead to prosecution or Civil Proceedings

TQ625 955



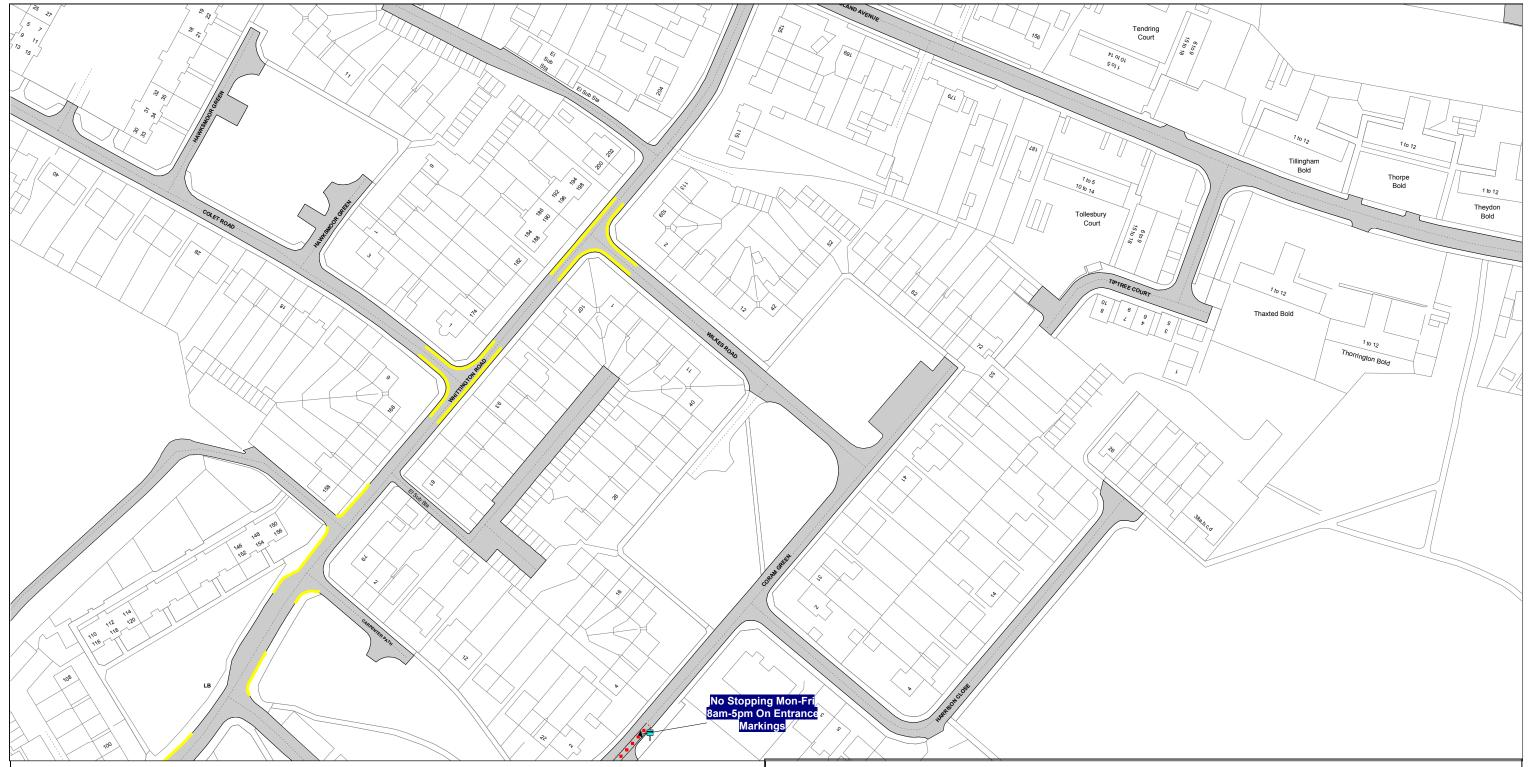
The South Essex Parking Partnership Civic Centre Duke Street Chelmsford CM1 1JE



Essex County Council County Hall Chelmsford Essex

Sheet Revision Number: R

Sheet Active From:



SEE STATIC MAP SCHEDULE LEGEND FOR RESTRICTIONS DISPLAYED

Scale - 1:1250

@ A3

Metres

100

Title - South Essex Partnership -Street Waiting, Loading and Parking Plans

Produced from Ordnance Survey 1:1250 mapping with permission of the Controller of Her Majesty's Stationary Office (c) Crown Copyright Licence No. 100019602 Unauthorised reproduction infringes Crown Copyright and may lead to prosecution or Civil Proceedings

TQ625 955



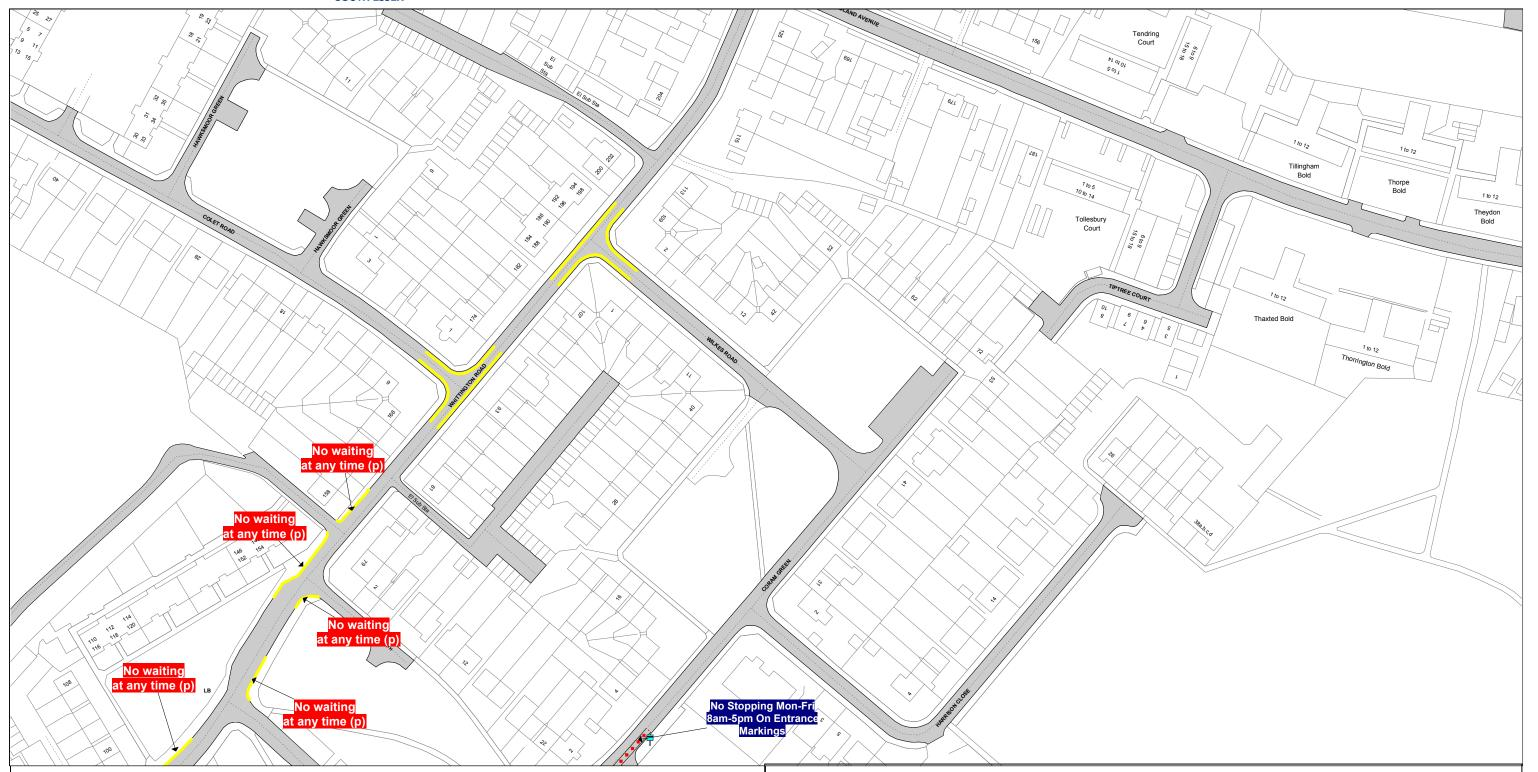
The South Essex Parking Partnership Civic Centre Duke Street Chelmsford CM1 1JE



Essex County Council County Hall Chelmsford Essex

Sheet Revision Number:

Sheet Active From: TBC



SEE STATIC MAP SCHEDULE LEGEND FOR RESTRICTIONS DISPLAYED

Scale - 1:1250

@ A3

Metres

100

Title - South Essex Partnership -Street Waiting, Loading and Parking Plans

Produced from Ordnance Survey 1:1250 mapping with permission of the Controller of Her Majesty's Stationary Office (c) Crown Copyright Licence No. 100019602 Unauthorised reproduction infringes Crown Copyright and may lead to prosecution or Civil Proceedings



STATIC MAP SCHEDULE LEGEND

DATE: **26/**05/2021

Pa**g**e 1 of 1

Orders, Non-Orders
Schedule shading patterns and restriction descriptions
Map Grid: Static Map Schedules

Order Types	————— Permit Parking Place
24hr Clearway	Prohibition of Verge Parking
Car Club Parking Place	Residents Parking Place
Disabled Badge Holders Parking	Restricted Parking Zone
Electric Vehicle Charging Place	Shared Use Parking Place
********* Entrance Marking (Mandatory)	———— Taxi Rank
————— Limited Waiting	• • • • Urban Clearway
Loading Place	Non-Order Types
Motorcycle Parking Place	Advisory Bay
+ No Loading	Advisory Disabled Bay
No Loading At Any Time	Bus Stand
No Waiting	Bus Stop
No Waiting At Any Time	Highways England Trunk Road
Other Bay	Keep Clear Entrance Marking (advisory)
———— Payment Parking Place	Pedestrian Crossing
Pedestrian Zone	Unrestricted Bay
Permit Parking Area	