



# The Roach Valley Way

is a circular walk of twenty three miles around south-east Essex leading you through a rich variety of landscapes from the ancient woodlands of Hockley to the expansive coastal margins of the Roach and Crouch estuaries.



The Roach Valley Way is clearly waymarked in both directions with its unique blue plaques and directional waymarkers. These together with the guide book, should make the walk easy to follow.

Allow nine hours if you intend to tackle it in a day, or attempt it in stages that suit your method of travel and the speed that you would wish to walk it.

Easy walking with some gentle climbs, the ground may be soft after rain and costal stretches are exposed to windy weather.

It is strongly recommended that strong comfortable ankle supporting footwear is worn and take additional waterproof and windproof clothing. A little food and water should be provided for the journey.

The route is clearly signposted and waymarked in both directions. Using this booklet should make your experience more enjoyable. We recommend that you use this leaflet in conjunction with the Ordnance Survey Explorer map numbered 175 and 176 available for purchase at most good book shops or online at www.ordnancesurvev.co.uk

For public transport information, contact the Essex Traffic Control Centre between 7am and 7pm on **0845 600 0110** or **www.essex.gov.uk/travel**.

Parking may be found in Rochford and Hockley Woods, on road parking in villages along the route.

If you have any problems whilst walking on the Roach Valley Way please let the Public Rights of Way team know by telephoning

**08457 430 430** or email **prow.web@essex.gov.uk** 

Essex County Council supports the Countryside Code, which helps members of the public respect, protect and enjoy the countryside.

### Follow the countryside code:

Be safe, plan ahead and follow any signs

Leave gates and property as you find them

Protect plants and animals and take your litter home

Keep dogs under close control

Consider other people

For more information on the Countryside Code visit **www.naturalengland.co.uk** 



Public Conveniences

Public Conveniences

Bus stop

Parking

Refreshments

Pootbridge

Finger post

Conveniences

Bus stop

Parking

Refreshments

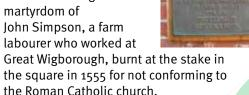
Public Conveniences

2

**Rochford** is a medieval market town, where Henry III granted market and fair rights to Guy de Rochford in 1257. There were two market squares, though only one remains today. The market ran for four centuries and was later revived in the eighteenth century. In 1707 a guildhall was built in the centre of the square to house pigs, the village fire engine and a barber shop and wool was weighed upstairs. The guildhall sadly fell into disrepair and was demolished in 1861. More demolition followed when an earthquake ruined a row of market side shops in 1884. The existing square was last used for cattle trading in 1959.

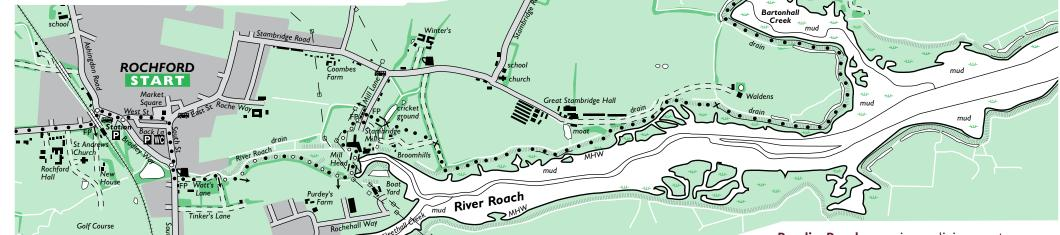
The Square has also been the scene of an execution. You can see a plaque on the corner of Market Alley, by the bakery, commemorating the martyrdom of John Simpson, a farm labourer who worked at







River Roach



Nearby was the parish pump which supplied the whole village with water at

one farthing a pailful.
This was superceded
by a horse drawn cart
which carried water
from Southend to be
sold in Rochford at
half a penny a pailful.



Broomhills was formerly the home of the 18th century magistrate, Captain John Harriott, founder of the Thames River Police. Despite his position, he made use of the illegal activity of smuggling, prevalent in the area at this time. In his 'Struggles through Life' he records how in 1786 he sought out smugglers at an inn in Dunkirk to obtain a boat ride home to England, knowing it would land within a few miles of his home at Stambridge.

Peculiar People - a unique religious sect indigenous to Essex, originated in Rochford. Their names come from the Book of Deuteronomy, chapter 14, "The Lord hath chosen thee to be a peculiar people unto himself". James Banyard, a Rochford shoe maker founded the sect in 1838. His congregation endured widespread hostility as their practices were regarded with suspicion. Their attire made them readily identified as the men were clean shaven and wore bowler hats, whilst the ladies wore black bonnets. They rejected orthodox medicine and were frequently in court on charges of manslaughter, however many cures were reported to occur in the homes and chapels of the Peculiars by anointing with oil and the laying on of hands.

**Stannett's Creek** was formerly a navigable watercourse from Paglesham but has since been dammed to form a settling lagoon which provides an important watering and preening site for resident wildfowl and overwintering birds such as dark bellied brent geese.



Stannett's Creeek

The O.B.S. Cottages were built in the mid 19th century by Lady Olivia Bernard Sparrow, who at the time owned South and East Hall Farms. During her lifetime, Lady Olivia strove to provide an education for the poorer children of Essex. During the early 19th century, there was no formal education system and the only schools which did exist were private, fee paying ones. The vast majority of poor children were therefore deprived of an education. Lady Olivia was responsible for the construction of Day Schools and, with the help of Rev Herschell, ensured that many of the poorer children of Hadleigh and Leigh were taught to read and write, providing opportunities previously denied to them.

O.S.B. Cottages, Paglesham

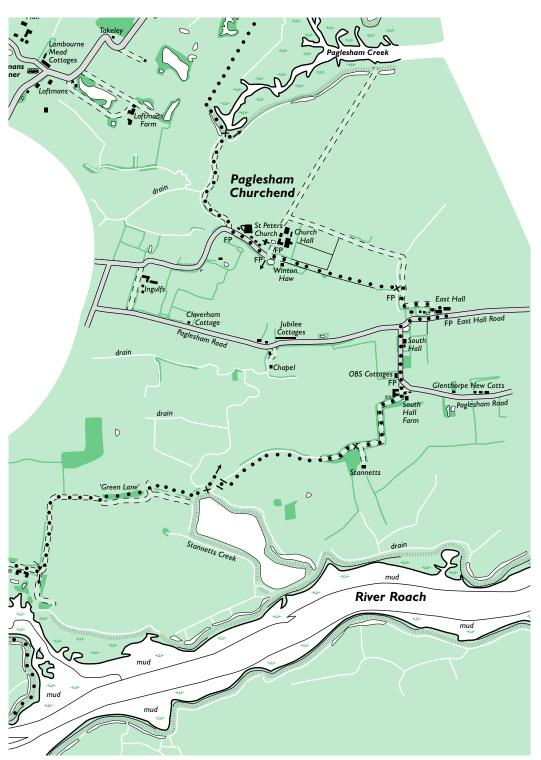


South Hall and East Hall, (so called because of their location in relation to St Peter's Church), are examples of early medieval farmsteads whose ownership can be traced back to two freemen during the reign of Edward the Confessor. The estates were eventually passed down to Lady Olivia Bernard Sparrow.

**East Hall**, the most easterly point of the walk, was formerly known as 'Paklesham Hall' and was once owned by Lord Rich of Rochford. In 1944, East Hall and the surrounding land was given to the nation for use by the National Vegetable Research Station for seed trials.

Both halls have now been replaced by modern houses, but the old brew house and part of its moat can still be seen at East Hall.

**Elm trees** were extensively planted on roadsides throughout most of Britain from Victorian times and in Essex became distinctive features of the rural landscape. These majestic trees provided local landmarks and three hollow elm pollards which stood on the bend of the road near East Hall until the early 1980s are the subject of much folklore. Known as the 'Three Old Widows', these hollow trees were reputedly used by smugglers to hide their booty and tales are told of up to £200 worth of silk being hidden in them at any one time. In 1888, J.F.T.W. a writer and journalist in the County, refers to these trees in 'A legend of Paglesham'. He tells how lovers would meet by the trees under the moonlight to spoon and listen to the nightingales. Unfortunately the trees have now gone but their memories live on through these stories.



#### Paglesham

The Roach Valley Way passes through many historic villages including Paglesham Churchend and Canewdon. In the 19th century, many of the residents of these two villages were employed in either agriculture, the oyster trade or boat building. However the mosaic of rivers and creeks provided a land and sea pattern ideal for one of the most lucrative occupations – smuggling! This 'free trade' reached its height in the late 18th to early 19th century when almost the entire local population seems to have been implicated to a greater or lesser extent.

The most notorious Paglesham smuggler was William Blyth, aka 'Hard Apple'. He was a churchwarden and grocer in the village and used pages torn from the parish registers to wrap up butter and bacon! He is renowned not only for his exploits with Custom officials but also for consuming whole kegs of brandy and eating wine glasses!

The ovster has throughout history played an important role in the coastal diet and economy, and no more so than at Paglesham. While in early history, oysters would simply be dredged straight from the mud flats or layings, of rivers and estuaries, by the 18th century the cultivation of oysters had become an increasingly specialised and large scale industry. This culminated in the 19th century with the establishment of large companies such as the Roach River Company. The peak of oyster cultivation came in the mid nineteenth century, at a time when oysters were considered the common food of poor Londoners. During its heyday there were approximately 80 to 100 boats and 160 to 200 people engaged in the industry on the Crouch and Roach estuaries. The industry began to decline at the beginning of the 20th century and despite many attempts to revive it, it has never really recovered.



Paglesham Churchend

As you walk along the seawall from **Lion Creek** to **Lower Raypits Farm** it may seem quite remote and isolated but you are not alone. The patch of salt marsh, sea walls, mudflats and grazing marsh supports an abundance of wildlife and, as a result, both the Roach and Crouch Estuaries have been designated Sites of Special Scientific Interest by Natural England.

The estuary provides a valuable feeding ground and roosting area for visiting wildfowl and waders including the dark bellied brent geese now present in internationally important numbers. Other birds to look out for include blacktailed godwits, shovelers, shelducks, redshanks and dunlin, so don't forget your binoculars.


It is not only birds that make the Crouch and Roach special. The dykes and seawalls support nationally scarce plants such as beaked tassel weed and sea barley and more than 50 insects and spiders which are scarce or rare in Britain have been recorded, for example, the scarce emerald damselfly and Roesel's bush cricket. The grazing marsh and grassy seawalls are home to small mammals and birds of prey such as hen harriers and short eared owls can be seen hunting over the grassland in winter.



Old Fleet River Crouch Wallasea Island **Paglesham** Churchend Adder (David Warner/EWT)

#### Canewdon

Throughout the 19th century, superstition was prevalent amongst the people of the Rochford Hundred and belief in witchcraft and ghosts was common place. As you stand at the top of **Beacon Hill** at Canewdon, next to **St Nicholas' Church**, cast your eyes northwards down towards the River Crouch and you may catch sight of the ghost of a headless woman dressed in silk. She has been seen riding down the hill towards the river. On reaching the Crouch she is said to disappear only to reappear on the other side of the water.

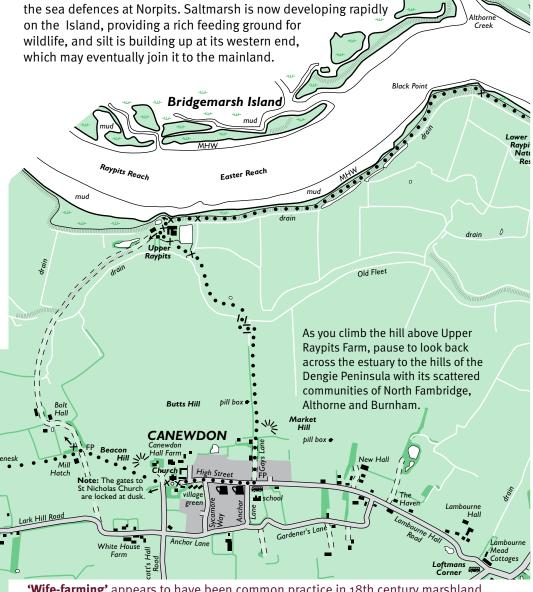


St Nicolas Church, Canewdon



High Street, Canewdon

Even today, Canewdon has a reputation as the centre of witchcraft in the County. Some believe that witches still exist in the village and claim that whenever a stone falls from the church tower a witch dies, only to be immediately replaced by another. The witches of Canewdon are reputed to be allergic to wheeled traffic and cast severe glances in the direction of any offending vehicles, bringing them to a sudden halt. Some local cyclists are still reluctant to ride into the village for fear that their wheels will seize up but you should be safe walking!



**Bridgemarsh Island** was originally protected from the sea on all sides.

In the Great Tide of 1953, the coast suffered serious flooding and the

remains of the Island's walls were salvaged to fill the last breach in

'Wife-farming' appears to have been common practice in 18th century marshland Essex. In his journey through Essex, Daniel Defoe, author of 'Robinson Crusoe' and 'Moll Flanders', tells of frequent encounters with men boasting fifteen or more wives. Wives were sought from the 'uplands' and taken back to the marshes to live. The men, born and bred on the marshes, fared well in the inclement weather but their wives, unaccustomed to such a harsh environment, soon took ill and seldom lasted more than a year. The story goes that men simply returned to the hills to fetch another. Such loyalty!


### **Hockley Woods**

This is one of the most extensive areas of ancient woodland in south Essex which has existed since about 12,000 BC when primeval woods covered the county after the last ice age. The name 'Hockley' includes the Saxon term 'ley' meaning 'woodland clearing'. Hockley Woods still span over 130 hectares and have a network of over 20km of ancient earth banks within them. marking boundaries between Saxon landowners and medieval parishes. The woods have been designated a Site of Special Interest (SSSI), by Natural England because of the variety of plants which grow in there. Oak and sweet chestnut prefer the higher ground, hornbeam grows in the wet clay, birch in the more acidic soil, and willows, hazel and ash line the streams. Many ground flora species such as dog's mercury, bluebell and wood anemone, will only thrive in the undisturbed soil of ancient woodlands. Hockley Woods are now managed by Rochford District Council using traditional woodland management techniques such as coppicing to conserve the diversity of plants and animals. HOCKLEY SP

PWC

Hockley

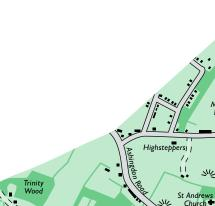
Woods

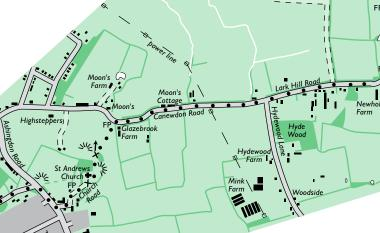




**HAWKWELL** 

Potash Wood






# **Ashingdon**

Formerly 'Assandune', 'Asses Hill' or 'Hill of Assa'. Ashingdon church was built on the site of a battle fought between King Canute and Edmond Ironside in 1016.

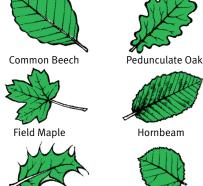
Canute, the Viking king, was victorious and built a minster of stone and lime on the hill for the souls of those who were slain. Today St Andrews Church stands on this site, housing a Danish flag and a model of a Viking ship both gifts from the Danish Embassy.

St Andrew's also features an old sundial carved into its wall by the south entrance and an unusual clock commemorating King Edward VII, try reading the time.



## Leaf identification

**ASHINGDON** 





Common Hawthorr

St Andrews Church. Ashingdon

**Gusted Hall** was named after Peter Gristede in the early fourteenth century. It passed to William Harrys in 1558, whose family attained great wealth and importance and was connected with the Percys, Earls of Northumberland.

In 1840, Gusted Hall estate contained 135 acres of woodland and pasture and was sold to George Wood, a solicitor from Rochford, who built up a valuable library of 3,250 books. He was also a keen horticulturist who planted orchards and shrubs on the estate. Some of his specimen trees can be seen today lining the northern boundary of **The Scrubs**.



#### **Brick Works**

Brick making is one of the world's most ancient crafts with sun dried bricks being made in the Middle East over 10,000 years ago. The Romans introduced brick making to England during the first century AD producing tile like bricks 1" to 2" thick and up to 24" square.

Following the fall of the Roman Empire, brick making in England lapsed until the twelfth century when Essex and Suffolk pioneered its revival. The lack of natural building stone and expansive clay soils led to extensive use of brick in Essex. It was also relatively cheap compared to building stone, strong and more durable than wood. The old brick works are long gone and the site redeveloped.



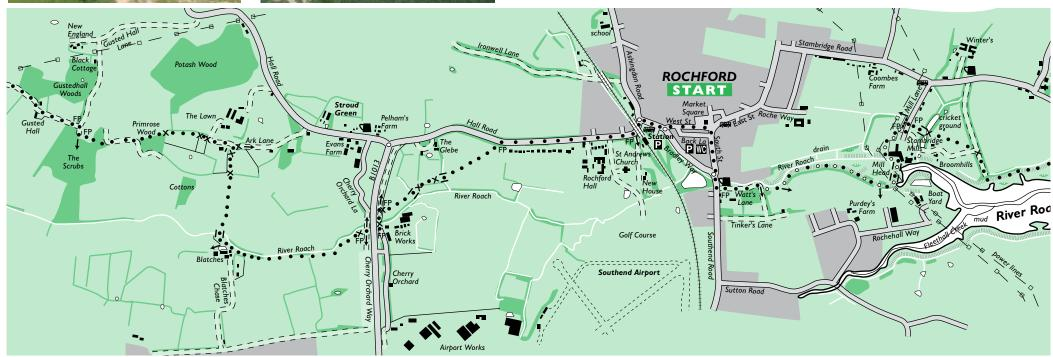
Rochford Hall dates back to the twelfth century and has been home to many noblemen, including the Earls of Ormond, Warwick and Wiltshire, Lord Rich, a tudor Chancellor of England and Thomas Boleyn, father of ill fated Anne. The Hall was once one of the greatest houses in the county, with walls up to 2'6" thick and between 3 to 4 courtyards.

The Hall suffered a turbulent history; the original stone manor house being demolished in the fifteenth century and rebuilt by Thomas Earl of Ormond. Further destruction was inflicted by fire when a candle was left on the altar in the private chapel. Between 1429 and 1433, Mathew Brykmason and his 'Brekman' were paid for building the vault of a new chapel, repairing walls, underpinning a new barn and making the end of the old parlour next to the moat with stones called Bryke. It was restored again by Thomas Boleyn and later improved by Lord Rich



during Henry VIII's reign. The ill fated hall caught fire once again in 1760 and remained in ruins for some time. Eventually its Elizabethan windows were replaced and Tudor brickwork plastered over. The Hall is now home to a golf club and private residencies.

As you pass under the railway bridge to walk up West Street, note the culvert which carries a tributary of the River Roach and opposite the almshouses given by Richard Lord Rich in his will of 1567 but not built until the 17th century.





# This booklet is issued by

Essex County Council, Environment, Sustainability and Highways, Public Rights of Way Team. You can contact us in the following ways:

# By telephone:

0845 603 7631

### By post:

Essex County Council, Environment, Sustainability and Highways Public Rights of Way County Hall, Chelmsford, Essex CM1 1QH

# By email:

prow.web@essex.gov.uk

### **Visit our website:**

www.essex.gov.uk/prow

The information contained in this document can be translated, and/or made available in alternative formats, on request.

Published October 2010



